


Map Index

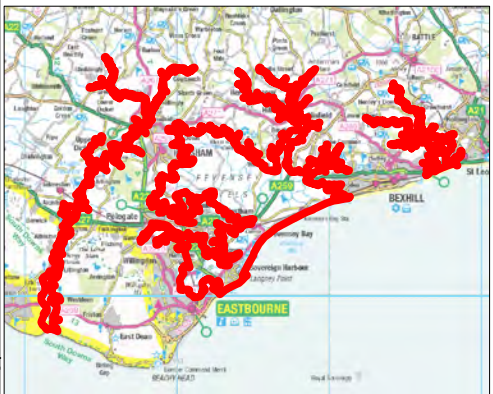



Pevensey and Cuckmere
Water Level Management Board

MAP KEY

Map Index	
Catchment Number	Catchment Name
CMT212G	Cuckmere (N)
CMT212G	Cuckmere (S)
CMT213P	Whelpley
CMT214P	Horse Eye and Down
CMT215P	Glynleigh
CMT216P	Manxey
CMT217G	Pevensey
CMT218P	Waterlot (N)
CMT218P	Waterlot (S)
CMT219P	Star Inn
CMT220P	Barnhorn
CMT221G	Combe Haven
CMT222G	Willingdon and Langney

KEY





SCALE	MAP No.
BEST FIT	Reproduced by permission of Ordnance Survey on behalf of HMSO. © Crown copyright and database right 2016. All rights reserved. Ordnance Survey 100057850.
PLOT DATE	
21/10/2016	PCWLMB
FILE NAME	
PevenseyCuckmereWLMB	